

"Violence Prevention through Urban Upgrading in Khayelitsha – Social, Situational and Institutional Crime Prevention: Achievements and Trends of a Bilateral Financial Cooperation Programme"

von

Chris Giles Alastair Graham Michael Krause Udo Lange

Dokument aus der Internetdokumentation des Deutschen Präventionstages www.praeventionstag.de Herausgegeben von Hans-Jürgen Kerner und Erich Marks im Auftrag der Deutschen Stiftung für Verbrechensverhütung und Straffälligenhilfe (DVS)

Zur Zitation:

Chris Giles, Alastair Graham, Michael Krause, Udo Lange: Violence Prevention through Urban Upgrading in Khayelitsha – Social, Situational and Institutional Crime Prevention: Achievements and Trends of a Bilateral Financial Cooperation Programme, in: Kerner, Hans-Jürgen u. Marks, Erich (Hrsg.), Internetdokumentation des Deutschen Präventionstages. Hannover 2009, www.praeventionstag.de/Dokumentation.cms/858

Achievements and Trends



Violence Prevention through Urban Upgrading

Achievements and Trends of a Bilateral Financial Cooperation Programme

3rd Annual International Forum within German Congress on Crime Prevention,

June 9, 2009 Hannover Congress Centrum, Hannover, Germany



Representatives of VPUU

- Mr. Alastair Graham, City of Cape Town
- Mr. Chris Giles, AHT Khayelitsha Consortium, Cape Town
- Mr. Udo Lange, AHT Germany
- Ms. Isabel Huber, KfW Frankfurt
- Ms. Verena Willand, KfW Frankfurt

Apologies:

Mr. Michael Krause, AHT Khayelitsha Consortium Team leader

Mr. Sicelo Nkhola, Coordinator Community Facilitators, City of Cape Town



Table of Contents

- Introducing the VPUU Programme
- VPUU Concept and Methodology
- Situational Crime Prevention
- Social Crime Prevention
- Institutional Crime Prevention
- Monitoring and Evaluation
- **Opening of VPUU Facilities**
- Trends



Partnership and History

 Feasibility Study undertaken with respect to initiating a Violence Prevention though Urban Upgrading Programme in Cape Town, South Africa, 2002

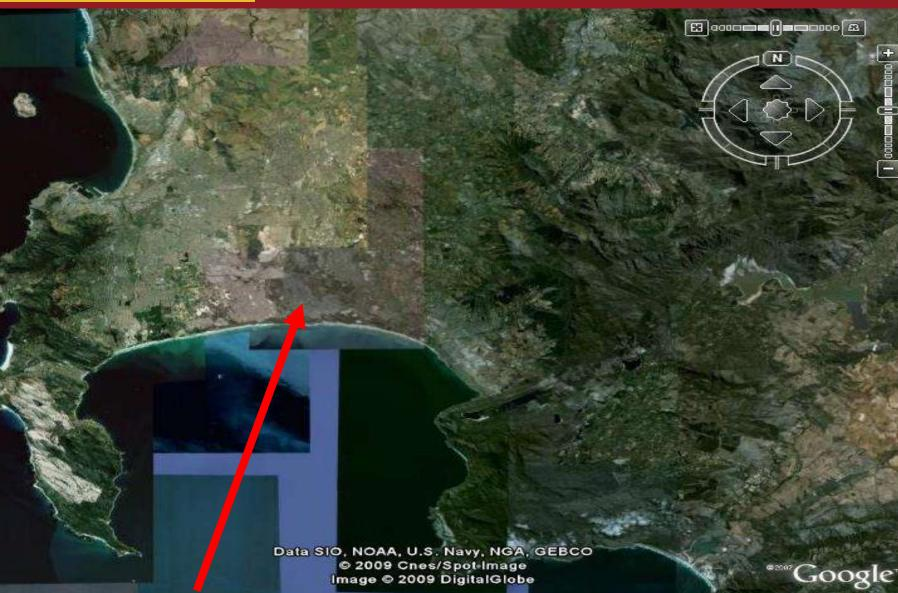
- Agreement concerning Financial Cooperation between the Government of the Federal Republic of Germany and the Government of the Republic of South Africa, (10th Dec 2003)

- Separate agreement setting up the implementation of the Violence Prevention through Urban Upgrading Programme, VPUU between the City of Cape Town and the German Development Bank, KfW, (26th July 2004)

- Commencement of implementation of the VPUU programme in Khayelitsha, Cape Town, (Sept 2005)



Introducting Khayelitsha Township



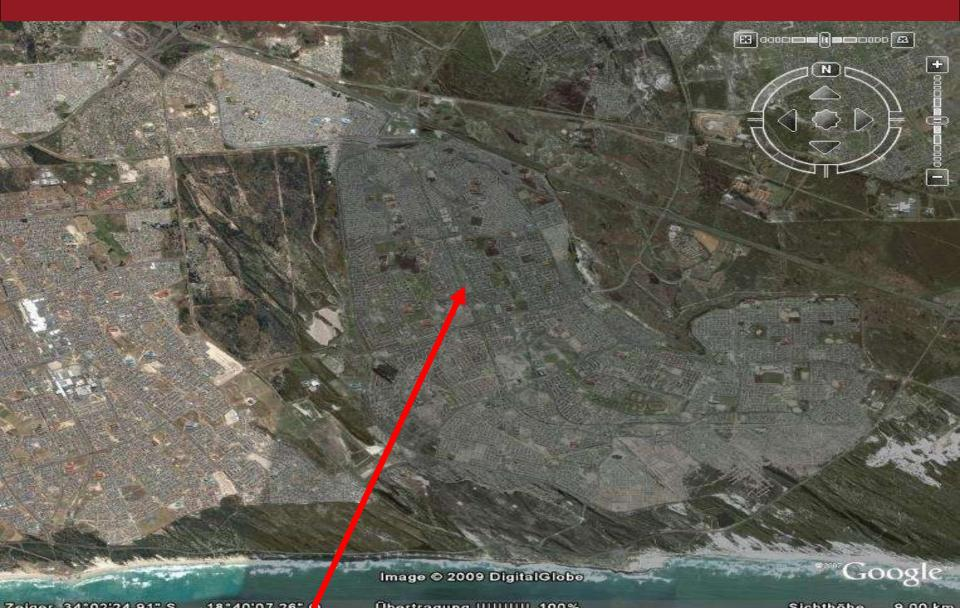
Zeiger 34°03'34.40" S

18°48'54.47" O

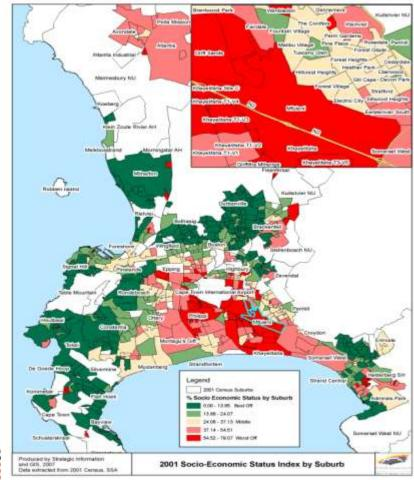
Obertragung ||||||||| 100%

Sichthöhe 83.70 km

Introducing Khayelitsha Township



Introducing Khayelitsha Township



TAD

.

Introducing Khayelitsha Township

Harsh reality on the ground:

Murders in Harare (as one part of Khayelitsha) April 2007 to March 2008

175 murders (plus 73 attempted, plus 532 GBH)

To compare

Murders in Western Cape Province in same period

2.836

Murders in South Africa in same period

18.487



Reality of Violence



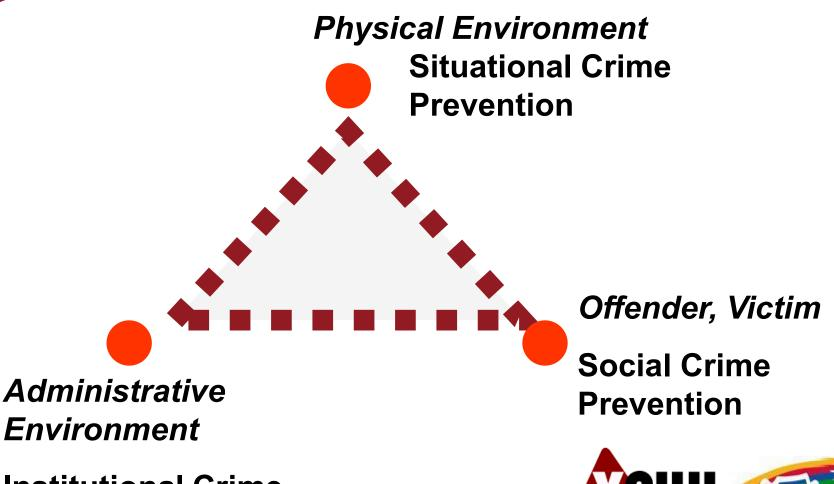
Goals of VPUU Programme

Within identified Geographic Focus Areas:

- Increase safety
- Upgrade low income neighbourhoods
- Improve socio economic situation







Institutional Crime Prevention

CITY OF CAPE TOWN ISIXEKO SASEKAPA STAD KAAPSTA

Methodology: Safe Node Areas



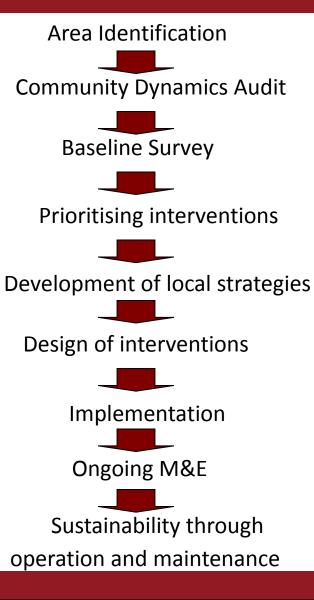
South Africa



rough one an Upgrading city of CAPE 1

Methodology: Process


Social Compact



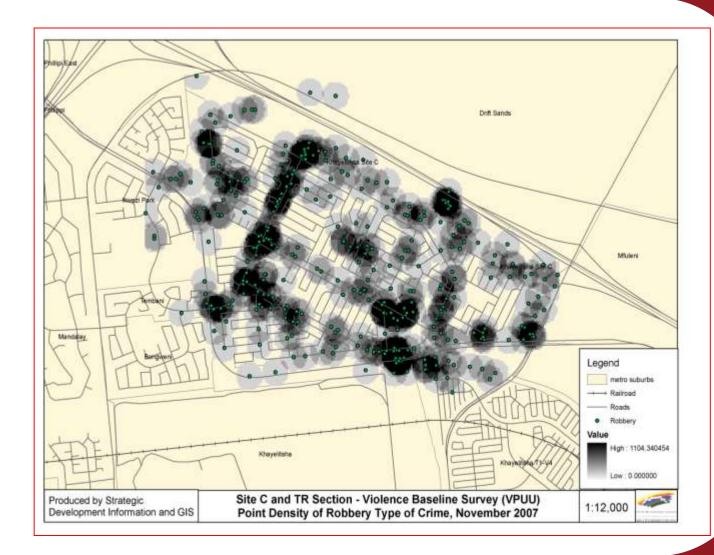
Capacity Building Mentorship

- Trust,
- Accountability,
- Set of principles,
- Developmental approach

Site C Area Identification

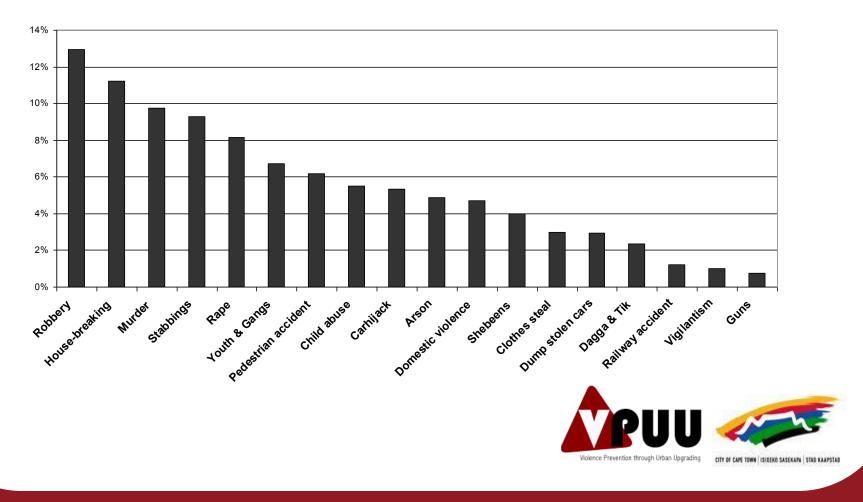


Site C Baseline Survey



Site C Crime Survey

Priority crime and violence



Site C Business Survey

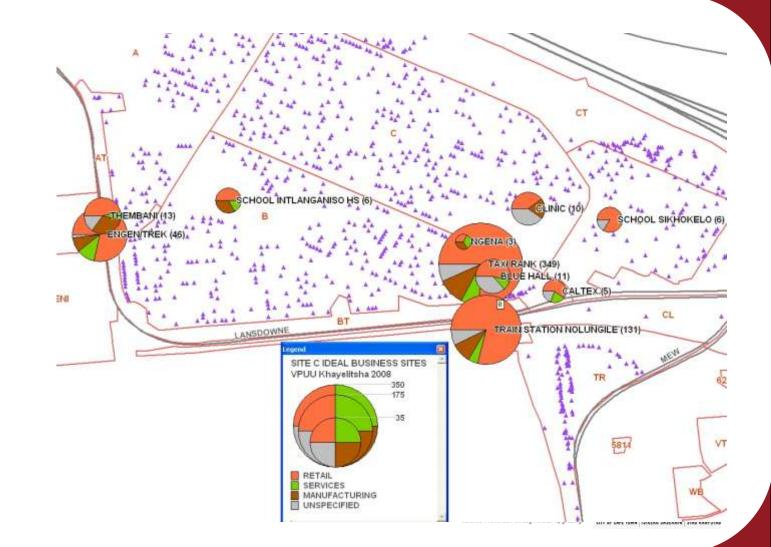
- 10,819 sites visited
- 2,079 in-depth interviews were conducted in phase two
- 98 percent of all identified businesses
- Survey was conducted between 4 February to 29 March 2008.



Site C Business Survey



Site C Business Survey



Situational Crime Prevention

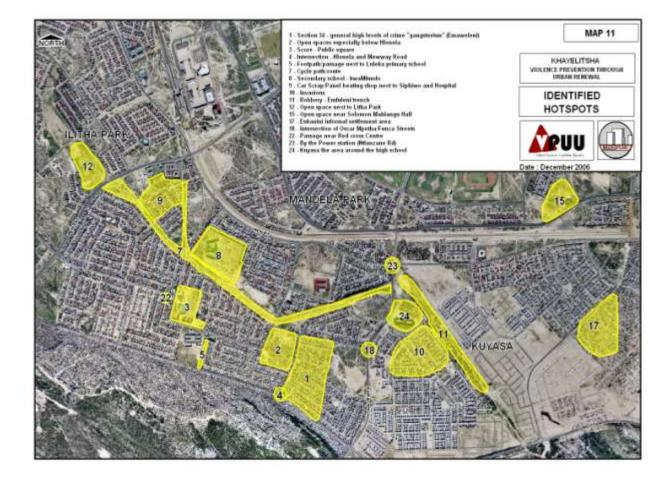
ltem

Design and Construction of SNA's

Desired outcome

- Active Boxes along major pedestrian walkways,
- safe walkways,
- safe public urban spaces,
- public buildings,
- business opportunities,
- work live units,
- in fill housing,
- sport and recreation facilities in public space and on school premises

Situational Crime Prevention



Public facilities / toilets
Informal trader infrastructure
Retail / commercial
Lighting
Pedestrian walkways
Live work units

Formal soccer field
 Floodlights
 Live work units

•Clubhouse / caretakers flat

Multi-purpose courts

Cricket nets

Active box safe house

Informal kick abouts

•Centre for Hope / artificial turf

•Street lighting

Pedestrian walkways

Mandela Peace parkActive box safe house

Safe well lit walkways
Active box safe house
Retail and informal trading
Sports facilities at school

•Safe well lit walkways •Residential / live work units •Office / medical centre •Library •Public Square / Public Viewing •Youth Centre •Business Hub •Church Centre •Live work units •Business premises



Situational Crime Prevention

Urban Design Principles for a safe Neighbourhood

- Guideline that allows decision makers to develop a vision along the values of integrated planning for safe neighbourhoods
- Training courses for councillors, decision makers, to be used as standard publication from City for developments in township projects



Social Crime Prevention

- Complimentary to Situational and Institutional Crime Prevention pillars
- Promotes understanding and use of resources
- Rapid implementation: 'introduces' VPUU
- Increases number of beneficiaries
- Widens the area of impact
- Service delivery
- Training, mentoring and co-ordinating existing structures and organisations



Social Crime Prevention

- Gender-based Violence: Anti Rape
- Legal Aid
- Civilian Patrols, Street Committees
- Social Development Fund
- Early Childhood Development
- Prevention of Violence in Schools
- Develop local M&E capacity



Social Crime Prevention



Gender Violence Simelela Network agree how to work in unison



........e Prevention through Urban Upgrading

CITY OF CAPE TOWN ISIXEKO SASEKAPA STAD KAAPSTA

Identifying Local Boundaries



Partnership: scope and challenge

- 15 partner organisations
- Department of Justice --- 2-person informal
 - 673 Protection Orders, 14,768 Public education
 600 women 150 children 75 men each day
- Attrition rate now is 43%
- Conviction rate now is 5%
- No incidence data for planning
- Legislated minimum stds not implemented
- GOAL: JUSTICE CENTRE



Institutional Crime Prevention

Item	Desired outcome
Operation and Maintenance	facilities and spaces are operated by local organisations to ensure sustainability
Business Dev. Skills	local business sector has improved
M&E	feedback, assessment of action, review, adaptation
Mainstreaming violence prevention	integrated planning budgeting, implementation
Community Participation	Dialogue with community on what, how, when

Institutional Crime Prevention

- Community Delivery of Services Good
 Practice Guide
- Preparing community groups to manage facilities
- Financial sustainability plan for facilities
- Establishment of Khayelitsha Community Trust as owner of the facilities
- Local Economic Development Strategies
 based on baseline Business Survey







Monitoring and Evaluation

- Established a M+E Framework based on a KfW Logframe
- Focus is on participatory impact (indirect benefits) monitoring
- Projects of the 3 Components mentioned and VPUU as a whole are continuously monitored against indicators to inform VPUU Management and Partners
- Making decisions on the basis of performance can be perceived by leaders as a challenge to their authority
- There is also little experience within the community with their pressing needs to deal with repeated surveys asking about safety (perceptions)

M+E: Main Elements

- KfW Logframe
- Phase II: VPUU set of indicators, data flow, review (overview on current status) Indicators surveillance
- new VPUU Excel-Table Impact Monitoring



Example Indicators

Microsoft Excel - 01 Indicators revised 081114.xls

	<u>atei</u>		infüg	en Forma <u>t</u> E <u>x</u> tras	Date <u>n</u>	Eenster	2		
A	21 B	▼ fx C	DE	F	G F		i netrable cue		
1		Perceived and demonstrable Result 1 Result 2 Result 3							
3	,	A general increase in the safety of the population		General upgrading of low incom neighbourhoods as well as a bet provision of public and private so and commercial services to th population	ter ocial	competen	g the capabilities and cies of democratic unity structures		
4 5 6		 SAPS, City Police, NHW, and SANCO set and meet 50% of patrol targets in terms of numbers and areas, per year. 		2.1 Public Open Space manager plans are in place in 80% of Preci at the end of construction.		community m	v facilities have a civic anagement system in erative by project end		
7		 1.2 Reduction in murder rate by national average + 10% per year 		2.2 Urban Open Space managen is in place in 80% of Precincts at end of construction.		are zoning con	ally managed facilities npliant and collect 80% due by project end		
9		1.3 Statistically significant reduction in number of adult and child residents feeling unsafe by final year of project		2.3 Square meterage of office business space created and use		meetings are he	verall Reference Group eld throughout the span the project		

M+E: Service Provider

Lithe Tha Researchers CC is a registered Closed Corporation

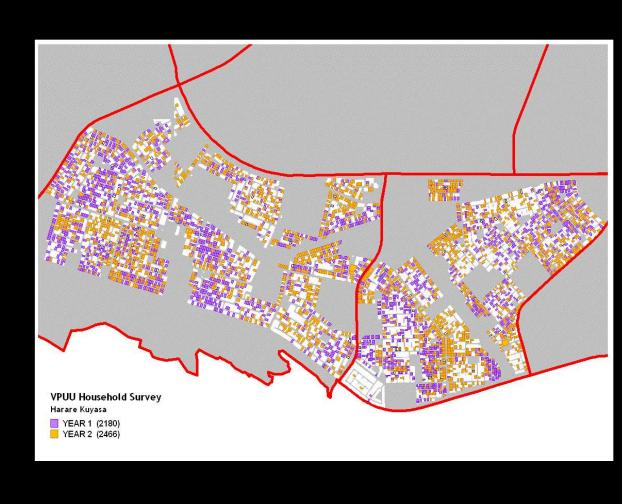
the 78

It is an <u>all-woman team</u> working in all 4 VPUU SNA

Household Survey weekly stratified random samples of 50 sites, 2180 in 2007, 2466 in 2008



M+E: Household Survey



10

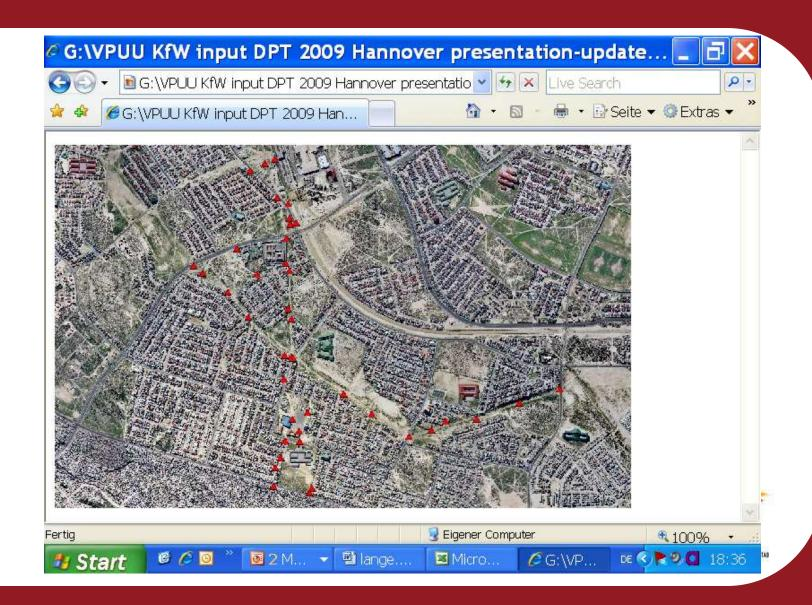
M+E: Service Provider

Monument Photos

- Status: 40 MP, 70 shots/month. MP's
- making change visible, encourage participation, pride in/care for new resources
- Reporting, poster, DPT, display in Active Boxes
- on VPUU homepage, see: www.vpuu.org



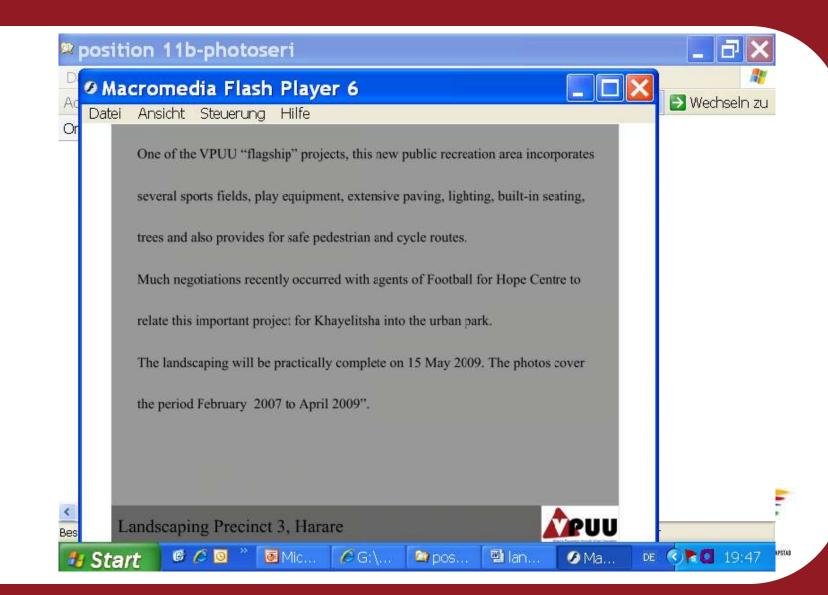
Map Monument Photos



Example Position 11 b

Ø Ma	cromedia Flash Player 6	_ 3 🗙
Datei	Ansicht Steuerung Hilfe	-
	"VPUU intervention Landscaping Precinct 3 in Harare:	💌 🛃 Wechseln zu
	This area was identified by community members as one of the worst crime	
	hotspots in 2006 during the baseline survey.	
	A major urban park was developed out of an unsightly and neglected engineering	
	feature (stormwater detention pond) to create a significant public amenity at a	
	strategic location in Harare	
L	andscaping Precinct 3, Harare	
Beschreibu	ing: Macromedia Flash Player 6.0 r21 Firma: Macromedia, Inc. Datei 4,37 MB 🔤 Eigener Com	puter
🥶 St	art 🦉 🖉 🧕 🦈 💽 Micros 🌈 G:\VP 😂 positi 🖉 Macro	DE 🔇 🍋 19:45

Example Position 11 b

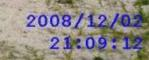
















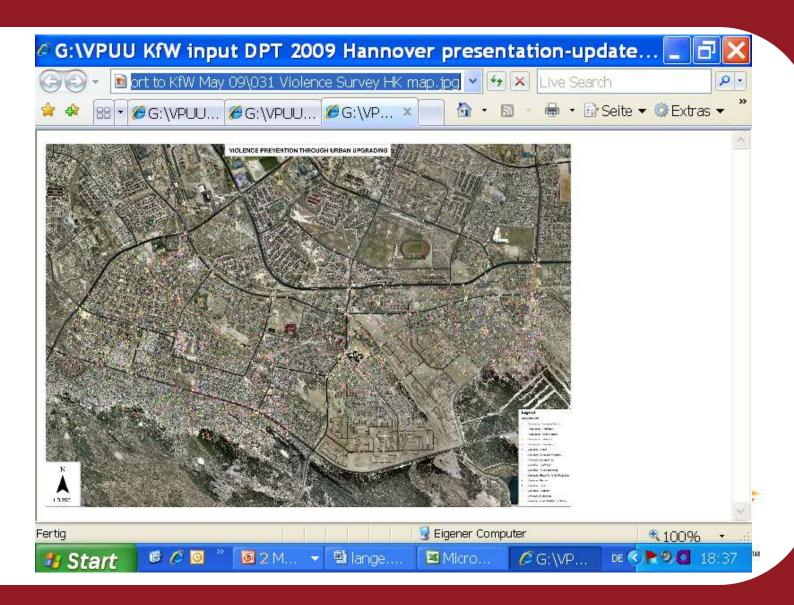
M+E: Other Examples

- Baseline Surveys: hotspots, crime mapping (data, perceptions) <u>HK</u> <u>hotspotHK</u> <u>hotspotCTR</u> <u>priorities</u>
- Household Survey / Selected Household Survey results HHS Graphs
- Dangerous Routes / Information to SAPS Routes map diurnals
- Info from Patrolling no. equip / Mosaic cases / Legal Aid cases / SDF finsum

- <u>other important data streams: xenophobic attacks xeno early</u> <u>childhood development (ECD) provision ECD lighting standards Light</u> <u>official boundaries bounds</u> local place-name boundaries <u>KL_MB</u>



Baseline Survey Hotspot Map

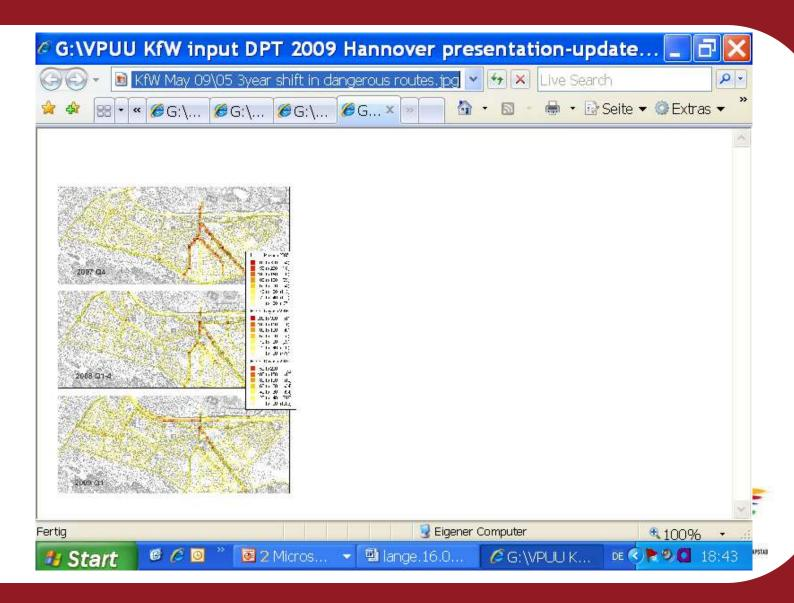


Household Survey Results

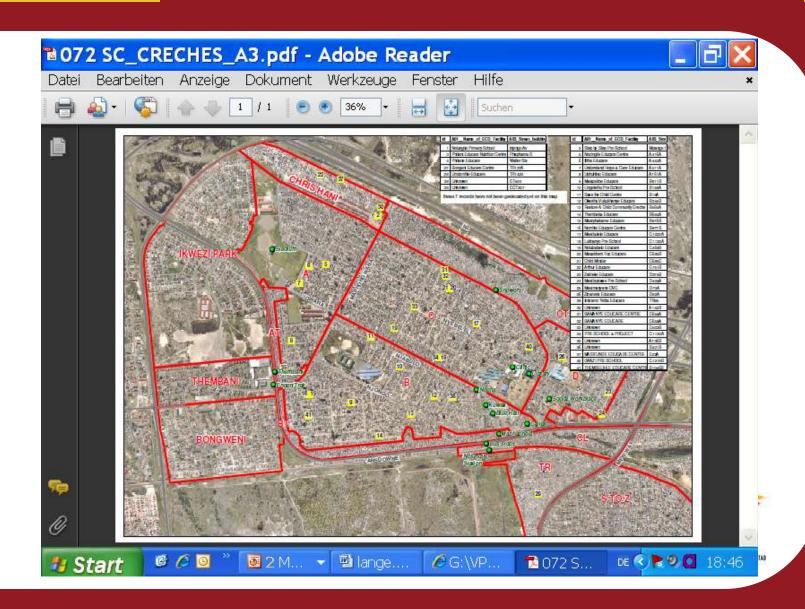
a,	<u>D</u> atei <u>B</u>	<u>earbeiten</u>	<u>A</u> nsicht (<u>E</u> infügen	Forma <u>t</u>	E <u>x</u> tras D	Date <u>n E</u> en:	ster <u>?</u>			- 8
¢	© 🖄 🖻) 💧 🖏 E	avoriten •	W <u>e</u> chseln	zu • 🗐 🗐						
	H26	▼ fx									
	A	В	С	D	E	F	G	Н		J	
1	Rape										
2	Sh	nape	pe Gender		Vul.age		Time		Day		
3	Area	77	Both		<6	35	00-06	19	Weekday	27	
1	Point	4	Female	100	7-12	19	06-12	12	Weekend	42	
5	Route	19	Male		13-17	23	12-18	19	Any	31	
3					18-25	19	18-24	50			
7					26-35	4					
3					36-55						
3					56+						
0											
1											
2		Children: Robbery								_	
3	Sh	Shape Gender		der	Vul.age		Time		Day		
4	Area	69	Both	164	<6	21	00-06	23	Weekday	172	
5	Point	15	Female	13	7-12	97	06-12	137	Weekend	7	
6	Route	98	Male	6	13-17	19	12-18	19	Any	4	
7					18-25	3	18-24	3			
18					26-35						
9					36-55						
20 I	< > > /	RatingsSoc			,56+				 / & Night / :		

Stan

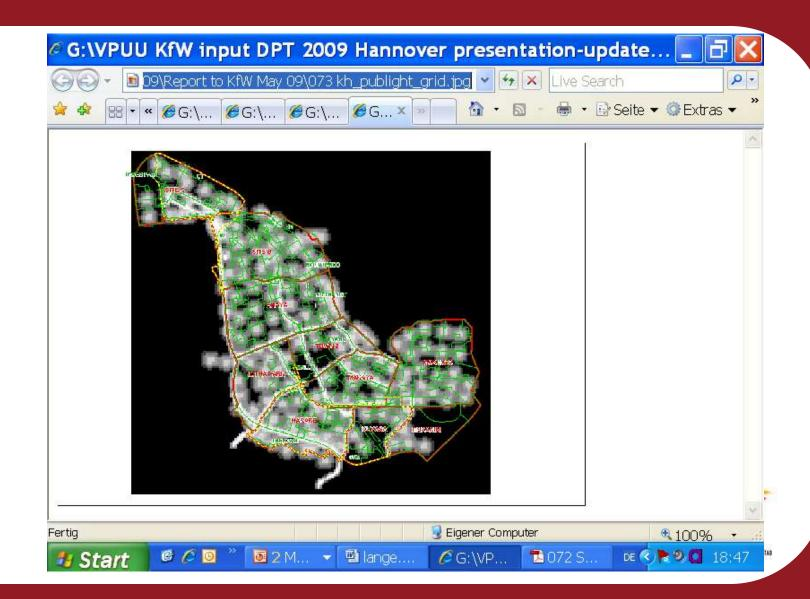
Dangerous Routes Map



Early Childhood Development Provision



Lighting Standards



M+E: Selected Findings

- M+E informs Reference Group and PMU, e.g. planning of SNA: via baseline and household surveys, patrolling reports, perception of municipal services

- M+E data interesting for 3rd parties: xenophobic violence, dangerous routes, preferred trading sites

- Trends of violence and safety perception indicate, that

- fewer commonly-feared segments, dispersed danger, reduced danger: by route maps map

- trend shows reduced fear: by data on perception of crime HH
- awareness of situational interventions increasing recently HH





The first 3 VPUU facilities were handed over to the Community,

in presence of the Premier of Western Cape Province, the Mayor of Cape Town, the German Ambassador, the Chairperson of the Khayelitsha Development Forum and KfW Representatives,

and thousands of residents of Khayelitsha









CITY OF CAPE TOWN ISIXEKO SASEKAPA | STAD KAAPSTAD









Trends

- Site C and TR section, two more SNA
- Roll out to Manenberg Area
- Roll out to Informal Settlements
- Second VPUU in Port Elizabeth
- Mainstreaming of VPUU within all levels of Government



Thank you. More information on www.vpuu.org

